

Location: Campbells Road

Latitude: 39.638084 Longitude: -84.809282

Viewpoint #: 6

Location: Campbells Road

Latitude: 39.638577 Longitude: -84.805524





Angelina Solar Dixon and Israel Townships, Preble County, Ohio Appendix B - Viewpoint Photolog Sheet 3 of 17



Location: Campbells Road

Latitude: 39.639723 Longitude: -84.805069

Viewpoint #: 8

Location: intersection of Campbells Road, County Road 41 (Fairhaven College CRNR Road) & Fairhaven Road

Latitude: 39.640235 Longitude: -84.795774



Angelina Solar Dixon and Israel Townships, Preble County, Ohio Appendix B - Viewpoint Photolog

Sheet 4 of 17



Location: County Road 41 (Fairhaven College CRNR Road)

Latitude: 39.636801 Longitude: -84.796221

Viewpoint #: 10

Location: County Road 41 (Fairhaven College CRNR Road)

Latitude: 39.630614 Longitude: -84.79604







Location: interseciton of State Route 725 & County Road 41 (Fairhaven College CRNR Road

Latitude: 39.626399 Longitude: -84.796547

Viewpoint #: 12

Location: State Route 725

Latitude: 39.626458 Longitude: -84.804764



Angelina Solar Dixon and Israel Townships, Preble County, Ohio Appendix B - Viewpoint Photolog Sheet 6 of 17





Location: intersection of State Route 725 & S State Line Road

Latitude: 39.626528 Longitude: -84.812452

Viewpoint #: 14

Location: S State Line Rd


Latitude: 39.643617 Longitude: -84.814676





Angelina Solar Dixon and Israel Townships, Preble County, Ohio Appendix B - Viewpoint Photolog

Sheet 7 of 17



Location: S State Line Rd

Latitude: 39.64982 Longitude: -84.814632

Viewpoint #: 16

Location: County Route 45 (Paint Creek 4 Mile Road)

Latitude: 39.655837 Longitude: -84.805837



Angelina Solar Dixon and Israel Townships, Preble County, Ohio Appendix B - Viewpoint Photolog Sheet 8 of 17





\$48-1

Viewpoint #: 17

Location: County Route 45 (Paint Creek 4 Mile Road)

Latitude: 39.655819 Longitude: -84.801333

Viewpoint #: 18

Location: County Road 41 (Fairhaven College CRNR Road)

Latitude: 39.654766 Longitude: -84.797005

Angelina Solar Dixon and Israel Townships, Preble County, Ohio Appendix B - Viewpoint Photolog Sheet 9 of 17







Location: intersection of County Route 41 (Fairhaven College CRNR Road) & County Route 45 (Paint Creek 4 Mile Road)

Latitude: 39.65573 Longitude: -84.797035

Viewpoint #: 20

Location: Van Ausdal Road

Latitude: 39.656404 Longitude: -84.797898



Angelina Solar Dixon and Israel Townships, Preble County, Ohio Appendix B - Viewpoint Photolog Sheet 10 of 17





Location: Toney-Lybrook Rd

Latitude: 39.665803 Longitude: -84.797795

Viewpoint #: 22

Location: State Route 177

Latitude: 39.659467 Longitude: -84.7911



Angelina Solar Dixon and Israel Townships, Preble County, Ohio Appendix B - Viewpoint Photolog Sheet 11 of 17





Location: State Route 177

Latitude: 39.651729 Longitude: -84.782519

Viewpoint #: 24


Location: intersection of State Route 177 and County Road 45 (Paint Creek 4 Mile Road)

Latitude: 39.655773 Longitude: -84.787592





Angelina Solar Dixon and Israel Townships, Preble County, Ohio Appendix B - Viewpoint Photolog Sheet 12 of 17



Location: County Route 45 (Paint Creek 4 Mile Road)

Latitude: 39.655798 Longitude: -84.793929

Viewpoint #: 26

Location: County Road 100 N (Goodwins Corner Road)

Latitude: 39.653787 Longitude: -84.818964



Angelina Solar Dixon and Israel Townships, Preble County, Ohio Appendix B - Viewpoint Photolog Sheet 13 of 17







Location: County Road 500 E (N 9 Mile Road)

Latitude: 39.645031 Longitude: -84.833705

Viewpoint #: 28

Location: County Road 500 E (N 9 Mile Road)


Latitude: 39.63715 Longitude: -84.833649



Angelina Solar Dixon and Israel Townships, Preble County, Ohio

Appendix B - Viewpoint Photolog Sheet 14 of 17







Location: County Road 500 E (N 9 Mile Road)

Latitude: 39.632791 Longitude: -84.833594

Viewpoint #: 30

Location: County Road 500 E (N 9 Mile Road)

Latitude: 39.629487 Longitude: -84.833539

Angelina Solar Dixon and Israel Townships, Preble County, Ohio Appendix B - Viewpoint Photolog Sheet 15 of 17





Location: County Road 500 E (N 9 Mile Road)

Latitude: 39.626611 Longitude: -84.833506

Viewpoint #: 32

Location: County Road 500 E (S 9 Mile Road)

Latitude: 39.619476 Longitude: -84.833449





Angelina Solar Dixon and Israel Townships, Preble County, Ohio Appendix B - Viewpoint Photolog

Sheet 16 of 17



Location: intersection of State Route 44 & County Road 500 E (S 9 Mile Road)

Latitude: 39.624594 Longitude: -84.833426

Viewpoint #: 34

Location: S State Line Road

Latitude: 39.623931 Longitude: -84.814681





Angelina Solar Dixon and Israel Townships, Preble County, Ohio Appendix B - Viewpoint Photolog Sheet 17 of 17

This foregoing document was electronically filed with the Public Utilities

Commission of Ohio Docketing Information System on

12/3/2018 2:39:22 PM

in

Case No(s). 18-1579-EL-BGN

Summary: Application Exhibit I, Part 2 of 2 electronically filed by Mr. Michael J. Settineri on behalf of Angelina Solar I, LLC