

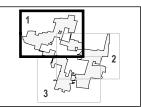
Hillcrest Solar Farm

Green Township, Brown County, Ohio

Figure 2: Map of Aerial View of Project Area

Pyranometer --- Collection Line Access Road --- Existing Transmission Line Staging Area Potential Solar Array Project Area Parcel Boundary Township Boundary County Boundary

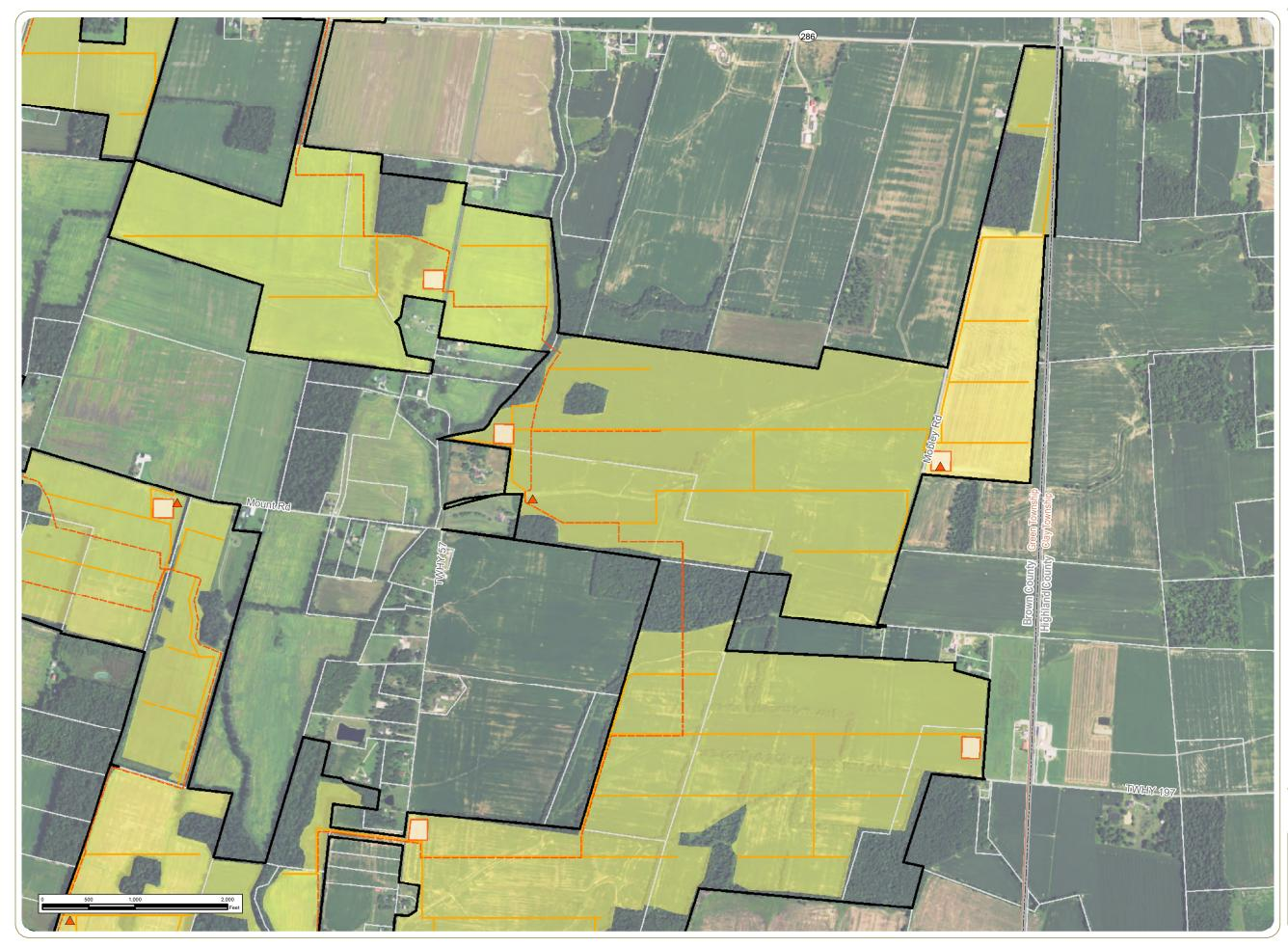
Sheet 1 of 3



- Notes: 1. Basemap: ESRI ArcGIS Online "World Imagery" map service. 2. Facility shapefiles, existing transmission lines, and parcel boundaries provided by ORR. 2. This map use apparented in ArcMap on
- This map was generated in ArcMap on June 20, 2017.
 Map Scale: 1:12,000







Hillcrest Solar Farm

Green Township, Brown County, Ohio

Figure 2: Map of Aerial View of Project Area



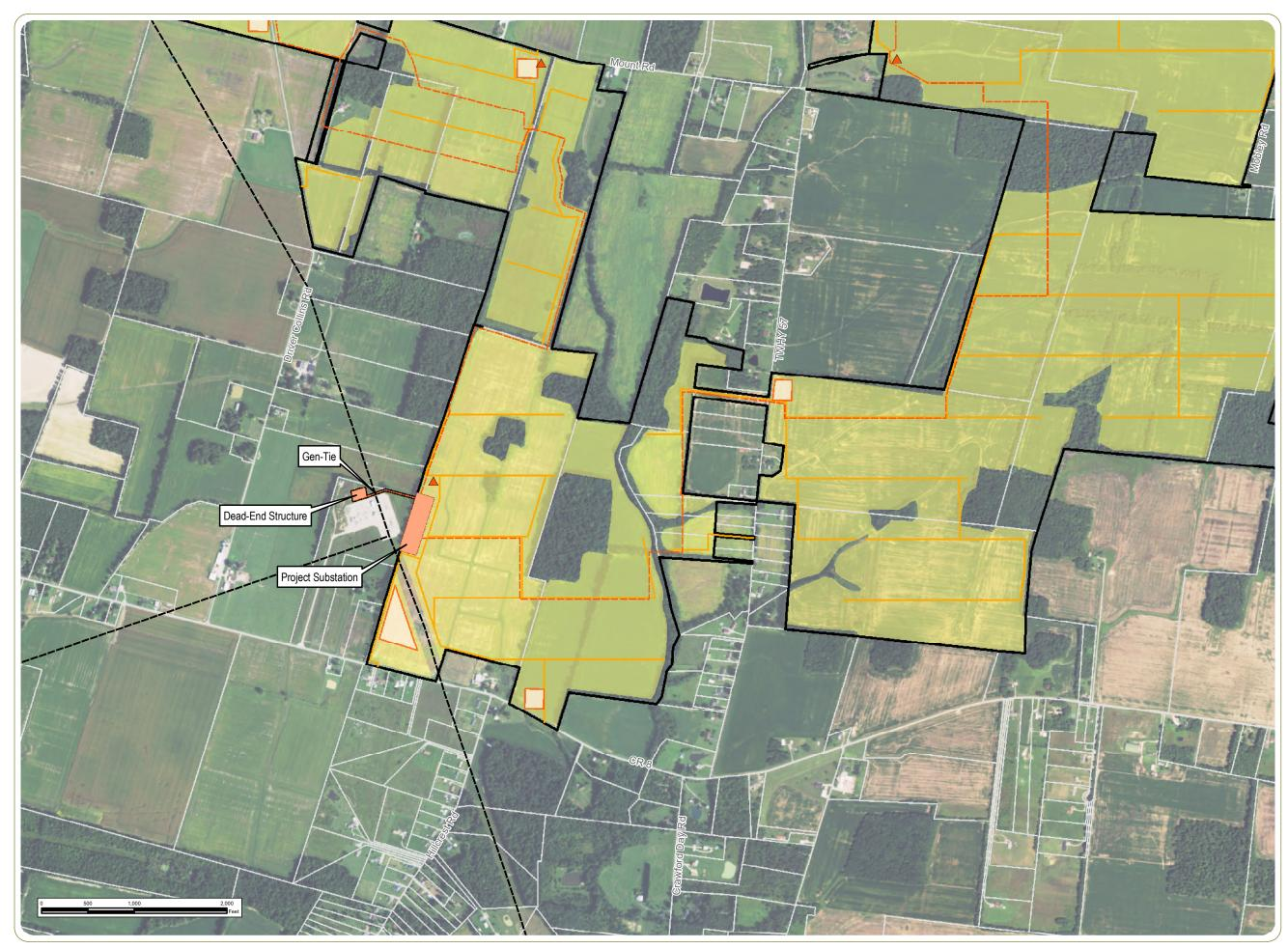
Sheet 2 of 3



- Notes:
 1. Basemap: ESRI ArcGIS Online "World Imagery" map service.
 2. Facility shapefiles, existing transmission lines, and parcel boundaries provided by ORR.
 3. This map was generated in ArcMap on June 20, 2017.
 4. Map Scale: 1:12,000







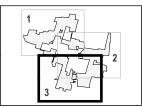
Hillcrest Solar Farm

Green Township, Brown County, Ohio

Figure 2: Map of Aerial View of Project Area

| | Pyranometer |
|------|----------------------------|
| | Collection Line |
| | Access Road |
| | Existing Transmission Line |
| | Staging Area |
| | Substation Facilities |
| | Potential Solar Array |
| | Project Area |
| | Parcel Boundary |
| 0773 | Township Boundary |
| | County Boundary |

Sheet 3 of 3



- Notes:
 1. Basemap: ESRI ArcGIS Online "World Imagery" map service.
 2. Facility shapefiles, existing transmission lines, and parcel boundaries provided by ORR.
 3. This map was generated in ArcMap on June 20, 2017.
 4. Map Scale: 1:12,000





This foregoing document was electronically filed with the Public Utilities

Commission of Ohio Docketing Information System on

6/29/2017 2:04:00 PM

in

Case No(s). 17-1152-EL-BGN

Summary: Application - Figure 2 electronically filed by Mr. Michael J. Settineri on behalf of Hillcrest Solar I, LLC