



everpower




Surface Water Delineation, and Plant Communities within 1/4 Mile of Facility - Grid D2

Please See Key for Legend

Date: February 2013

Project Number:



Produced using ArcGIS 9.3



wei ever




Surface Water Delineation, and Plant Communities within 1/4 Mile of Facility - Grid D3

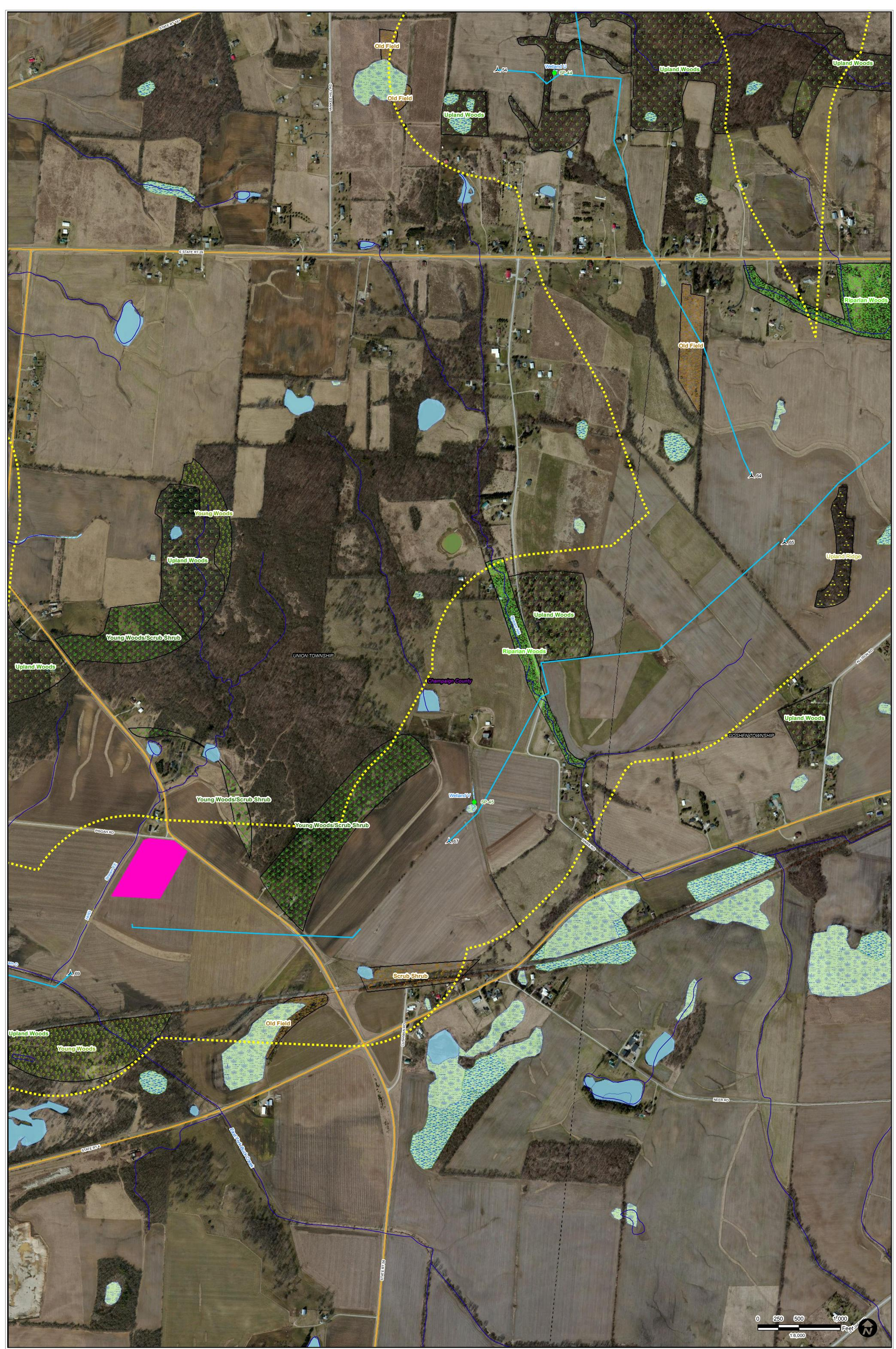
Please See Key for Legend

February 2013

Date:

Project Number:





everpower




Surface Water Delineation, and Plant Communities within ¹/₄ Mile of Facility - Grid D4

Please See Key for Legend

February 2013

Date:



Produced using ArcGIS 9.3

This foregoing document was electronically filed with the Public Utilities

Commission of Ohio Docketing Information System on

3/19/2013 4:22:30 PM

in

Case No(s). 13-0360-EL-BGA

Summary: Application Appendix C - Surface Water Report (51-54) electronically filed by Mr. Michael J. Settineri on behalf of Buckeye Wind LLC