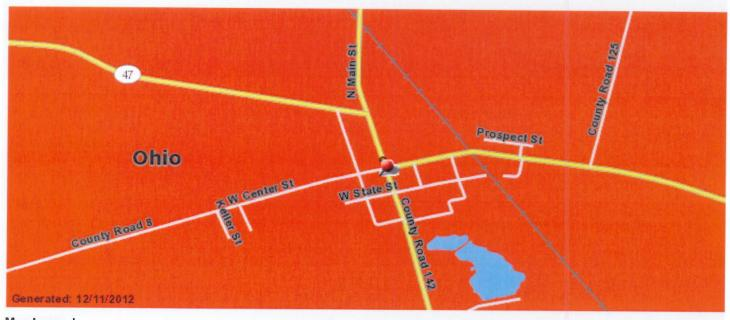
WEST MANSFIELD



Verizon Wireless Printer Friendly Coverage Map

Mapped Coverage Voice and Messaging

Mapped Location 103 N Main St West Mansfield, OH 43358-9561



Map Legend





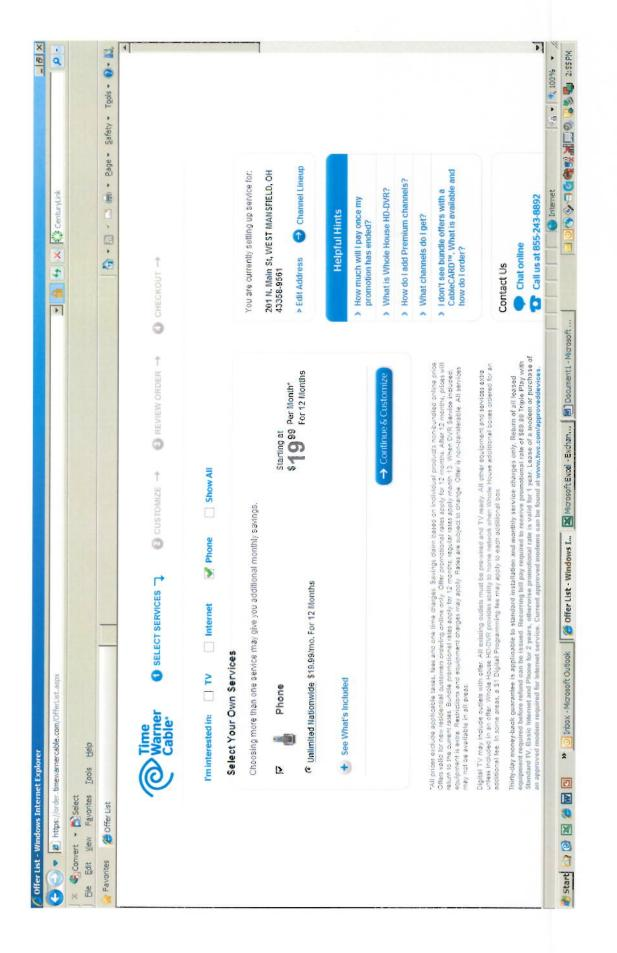
No Coverage

₩ZW Store

These Coverage Locator depictions apply to the following calling plans: Share Everything, Nationwide Calling Plans, Mobile Broadband and Prepaid.

Voice roaming charges will apply in the Canada and Mexico coverage areas unless you subscribe to the Share Everything or Nationwide Plus Canada/Mexico Plan.

These Coverage Locator maps depict predicted and approximate wireless coverage. The coverage areas shown do not guarante service availability, and may include locations with limited or no coverage. Even within a coverage area, there are many factors, including customer's equipment, terrain, proximity to buildings, foliage, and weather that may impact service. Some of the Coverage Areas include networks run by other carriers, the coverage depicted is based on their information and public sources, and we cannot ensure its accuracy.



WESTMINSTER



Verizon Wireless Printer Friendly Coverage Map

Mapped Coverage Voice and Messaging

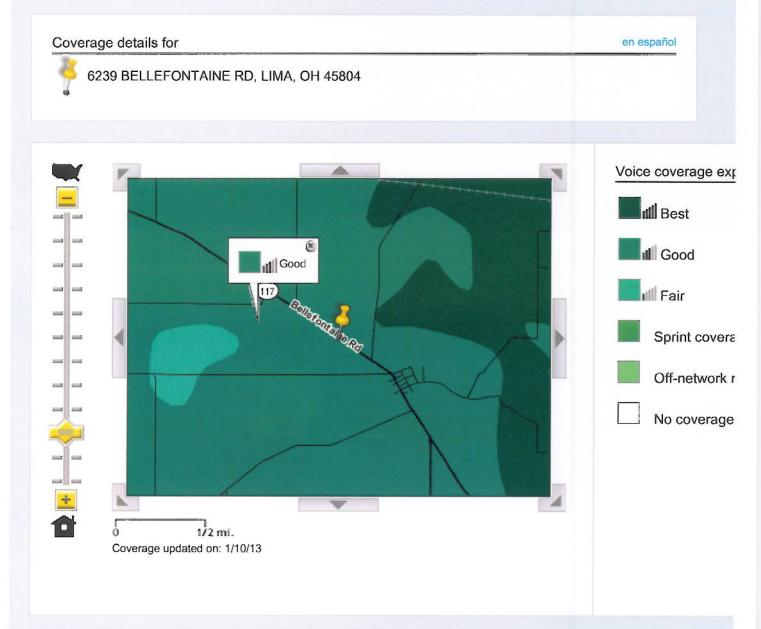
Mapped Location 6239 Bellefontaine Rd Lima, OH 45804-4409



These Coverage Locator depictions apply to the following calling plans: Share Everything, Nationwide Calling Plans, Mobile Broadband and Prepaid.

Voice roaming charges will apply in the Canada and Mexico coverage areas unless you subscribe to the Share Everything or Nationwide Plus Canada/Mexico Plan.

These Coverage Locator maps depict predicted and approximate wireless coverage. The coverage areas shown do not guarante service availability, and may include locations with limited or no coverage. Even within a coverage area, there are many factors, including customer's equipment, terrain, proximity to buildings, foliage, and weather that may impact service. Some of the Coverage Areas include networks run by other carriers, the coverage depicted is based on their information and public sources, and we cannot ensure its accuracy.



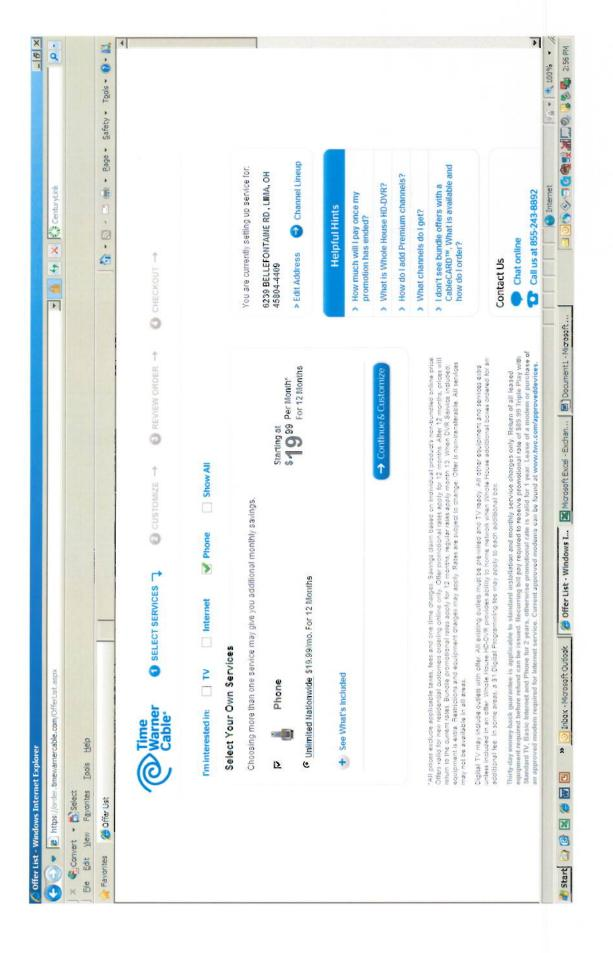
This tool provides high-level estimates of our wireless coverage. Coverage is not available everywhere and varies based on a number of factors.

>> Learn more

Our coverage maps provide high-level estimates of our coverage areas when using your device outdoors under optimal conditions. Coverage is coverage and signal strength is not an exact science.

There are gaps in coverage within our estimated coverage areas that, along with other factors both within and beyond our control (network prob device, structures, buildings, weather, geography, topography, etc.), will result in dropped and blocked connections, slower data speeds, or other

Services that rely on location information, such as E911 and GPS navigation, depend on your device's ability to acquire satellite signals (typicall coverage. E911 services also depend on local emergency service provider systems/support. Estimated future coverage subject to change.



WOODVILLE

Coverage Locator



Verizon Wireless Printer Friendly Coverage Map

Mapped Coverage Voice and Messaging Mapped Location 603 W Main St Woodville, OH



These Coverage Locator depictions apply to the following calling plans: Share Everything, Nationwide Calling Plans, Mobile Broadband and Prepaid.

Voice roaming charges will apply in the Canada and Mexico coverage areas unless you subscribe to the Share Everything or Nationwide Plus Canada/Mexico Plan.

These Coverage Locator maps depict predicted and approximate wireless coverage. The coverage areas shown do not guarante service availability, and may include locations with limited or no coverage. Even within a coverage area, there are many factors, including customer's equipment, terrain, proximity to buildings, foliage, and weather that may impact service. Some of the Coverage Areas include networks run by other carriers, the coverage depicted is based on their information and public sources, and we cannot ensure its accuracy.



This tool provides high-level estimates of our wireless coverage. Coverage is not available everywhere and varies based on a number of factors.

>> Learn more

Our coverage maps provide high-level estimates of our coverage areas when using your device outdoors under optimal conditions. Coverage is coverage and signal strength is not an exact science.

There are gaps in coverage within our estimated coverage areas that, along with other factors both within and beyond our control (network prob device, structures, buildings, weather, geography, topography, etc.), will result in dropped and blocked connections, slower data speeds, or other controls.

Services that rely on location information, such as E911 and GPS navigation, depend on your device's ability to acquire satellite signals (typicall coverage. E911 services also depend on local emergency service provider systems/support. Estimated future coverage subject to change.

YORK CENTER



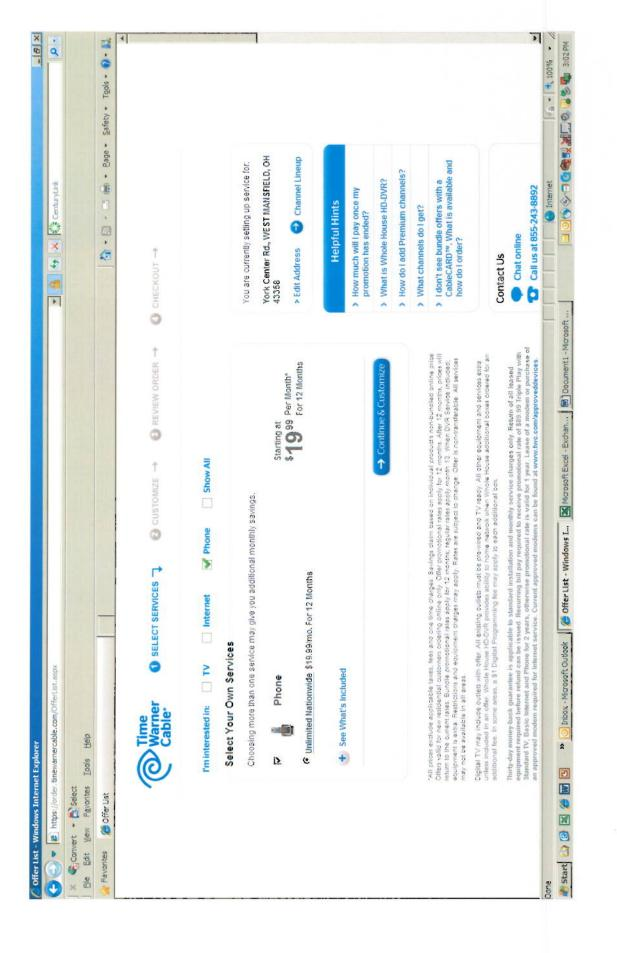
This tool provides high-level estimates of our wireless coverage. Coverage is not available everywhere and varies based on a number of factors.

>> Learn more

Our coverage maps provide high-level estimates of our coverage areas when using your device outdoors under optimal conditions. Coverage is coverage and signal strength is not an exact science.

There are gaps in coverage within our estimated coverage areas that, along with other factors both within and beyond our control (network prob device, structures, buildings, weather, geography, topography, etc.), will result in dropped and blocked connections, slower data speeds, or other controls.

Services that rely on location information, such as E911 and GPS navigation, depend on your device's ability to acquire satellite signals (typical coverage. E911 services also depend on local emergency service provider systems/support. Estimated future coverage subject to change.



This foregoing document was electronically filed with the Public Utilities

Commission of Ohio Docketing Information System on

5/13/2013 11:58:54 AM

in

Case No(s). 13-1163-TP-BLS

Summary: Application pusuant to Ohio Revised Code 4927.12(C)(3) 6 of 6 electronically filed by Gary Baki on behalf of United Telephone Company of Ohio dba CenturyLink